Re: Item No. 12.1

HALIFAX

Housing Accelerator Fund - Urgent Changes to Planning Documents for Housing & Suburban Housing Accelerator SMPS & LUB (MINORREV-2023-01065)

Regional Council, Public Hearing

About this presentation

- Background
- Process
- Public Engagement
- Overview of Proposed Changes
- First Reading Amendments
- Next Steps
- Recommendation

BACKGROUND

Process to Date

June 6, 2023: Council direction to submit application to the Housing Accelerator Fund (HAF)

Sept. 26, 2023: Council direction on the final agreement and direction to initiate amendments to planning documents by July 2024

Oct. 12, 2023: HRM & CMHC reach HAF Agreement

Jan. 17 – Feb. 16, 2024: Public comment period on proposed HAF changes to planning documents.

Related Processes:

July 11, 2023: Council initiates Suburban Planning process

June 20 – Oct. 23, 2023: Community engagement on Draft Regional Plan



Process to Date

April 23, 2024: First Reading, with Amendments

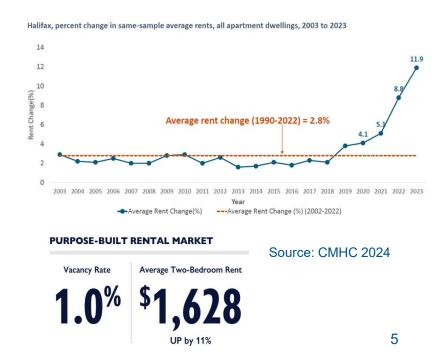
May 7, 2024: Notice of Public Hearing





Why do we need more housing?

- Housing affordability and availability are significant challenges for the municipality and across Canada.
- Rapid population growth (approx. 2-4.5% per year) has greatly increased demand for housing
- Growth pressures, along with challenging market and project conditions have led to a lack of supply in the market
- The rate of residential construction has not been able to keep up with the demand for housing
- Vacancy rates are low and prices continue to rise for renters and potential homeowners
- There is a need to act now to support the long-term availability of housing and to support individual projects in being realized more quickly





Intergovernmental Collaboration

Changes in support of:

- Council and public support for housing
- Provincial Housing Strategy
- Housing Accelerator Fund

What changes are being considered now?

- Enabling 4 units per lot as-of-right, where services exist in the municipality
- Increasing density and height in ER-3, COR and HR Zone and near transit corridors
- Increasing density in residential areas, with a focus on encouraging wood frame construction
- Increasing height and floor area ratio (FAR) in Centre Zones in the Regional Centre
- Increasing density near university and college campuses
- **Removing more parking requirements**
- Increasing as-of-right development approvals
- Protecting heritage and considering water and wastewater infrastructure
- Work with the Province to enable unilateral discharge of DAs



ENGAGEMENT

What We Heard – Report Attachment A 8

- Engagement January 17, 2024 February 16, 2024.
- What We Heard Report (Att. 8 of staff report)
 includes a summary of process and key themes as
 well as correspondence received





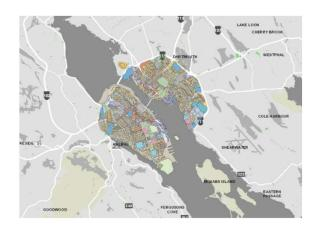
Information Resources

Further Information & Resources


Use the tabs below to access materials designed to help navigate the proposed changes.

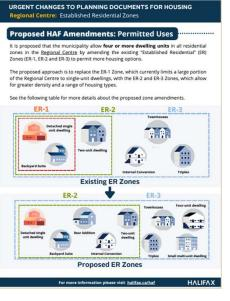
Interactive
MapFact SheetsStaff
PresentationsBackground
Documents

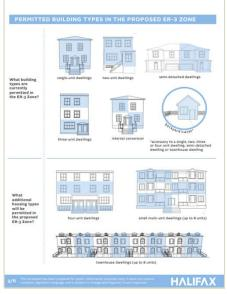
Interactive Map: use the interactive map to explore the revised zoning (updated with changes from First Reading)




Information Resources









What did we hear?

- The municipality received over 700 pieces of correspondence and five petitions
- Positive feedback included general support for action on the housing crisis, more housing, more transit-oriented development, and more gentle density in communities
- Concerns included losing community character, lack of infrastructure, and limited engagement on the proposed changes
- Local concerns accounted for approximately half of all feedback received. Concerns were focused on several neighbourhoods



How did we use this information?

- Public feedback is recorded and summarized in the What We Heard Report and will be included in the report to Regional Council
- Some of the changes in response to feedback include:
 - revised zoning and heights in areas near post-secondary institutions (Peninsula South and Peninsula North), and along Victoria Road
 - additional lot size and urban design requirements for Established Residential areas;
 - one new and one expanded proposed Heritage Conservation District (HCD) in the Regional Centre
 - addressing additional site-specific requests in the Regional Centre;
 - minor changes to Suburban Opportunity Sites and a proposed second grouping of Suburban Opportunity Sites and suburban parking requirements







OVERVIEW

Report Structure

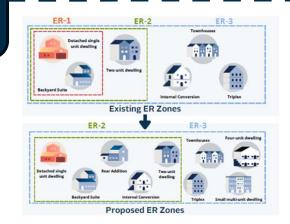
DISCUSSION

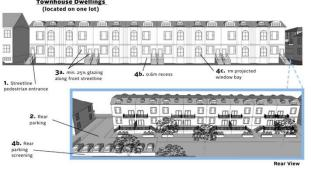
- Changes to the Centre Plan
- Changes to Planning Documents in the Urban Service Boundary
- Region-Wide Changes to Planning Documents
- Site-Specific Changes to Planning Documents
 - Centre Plan Site-Specific Requests
 - Suburban Plan Site-Specific Requests (Opportunity Sites)



Regional Centre – Key Changes Established Residential Zones

- Gentle Density: moving from 3 to 2 zones in Established Residential Zones (ER 2 & ER 3)
- **ER 2 Zone:** permit 2 units + backyard suites, rear additions & internal conversions
- **ER 3 Zone:** permit 4 units per lot + backyard suite; up to 8 units per lot based on lot size
- Max. Height: 8 m 11 m (ER-2); 11 m + 3 m for habitable peaked roof (ER-3)
- Bedroom Counts: removed, controlled by built form & Building Code
- Design Controls for 4 + units: screening for waste & parking screening, location of parking, max. building dimensions, setbacks, yards, articulation, entrances etc.



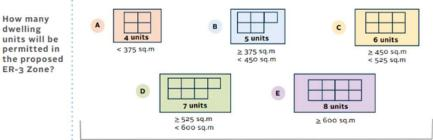


Regional Centre – Key Changes in Established Residential Zones

ER-3 Zone: Unit count & lot size



The proposed ER-3 Zone will permit at least 4 units on any lot and will allow up to 8 additional units as-of-right based on the size of the lot (see table below). Like the current ER-3 Zone, buildings will still need to meet setbacks, lot coverage, height maximums and other built form requirements.



Based on lot size, the proposed ER-3 Zone will permit up to 8 units per lot.

How many dwelling units will I be permitted on my lot?

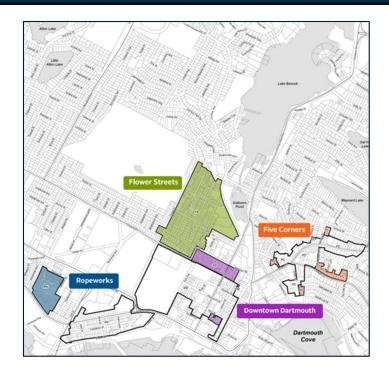
If your lot size is:	less than 375 square metres	at least 375 square metres but less than 450 square metres	at least 450 square metres but less than 525 square metres	at least 525 square metres but less than 600 square metres	greater than 600 square metres
You can have up to:	4 dwelling units per lot + 1 backyard suite	5 dwelling units per lot	6 dwelling units per lot	7 dwelling units per lot	8 dwelling units per lot

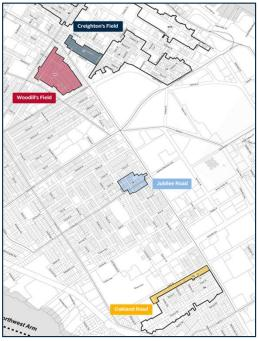
Regional Centre – Other Changes

- **Post-Secondary Institutions:** more multi-unit zoning & height increases on within walking distance from campus, and on select university sites
- Mixed-Use Areas: more height & Floor Area Ratio (FAR) increases eliminate all parking requirements, 1 new Centre, and 1 new FGN
- **Built Form Flexibility:** increased tower dimensions, streetwall stepback for mid-rise buildings
- Wood Construction: regulating height in storeys vs metres, streetwall exemption for up to 6 storeys wood buildings in HR zones
- Heritage: Minor expansions to 4 proposed Heritage Conservation Districts;
 Heritage DA in Downtown Halifax Zone; 4 new Heritage Conservation
 Districts



Regional Centre – Additional Proposed Heritage Conservation District Areas





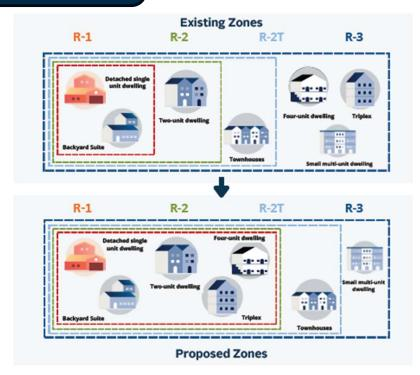
Attachment C1: MAP 20 1-3

19



Suburban Area – Key Changes

- Allow 4 units on a lot serviced by municipal water and sewer
- Reduce parking requirements for multi-unit dwellings
- Modernize by-laws to streamline approval of new housing developments



Region-Wide Changes

- Regional Plan Policy S-35 & S-36: more flexibility for accessory units
- Regional Subdivision By-law: minor housekeeping change for one site-specific request
- Region-Wide Changes to Planning Documents: increased flexibility for backyard suites and new accessibility requirements



Regional Centre – Site Specific Requests

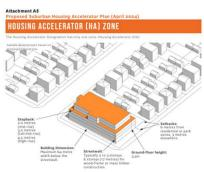
- Approximately 60 site-specific requests being recommended as part of HAF process (Att. A-6)
- Key considerations included:
 - Alignment with Centre Plan policy
 - Site Conditions
- NOTE:
 - The requests and our response is depicted in Attachment A6
 - Changes can be found in the Centre Plan Area policy and regulatory documents Attachment C1-C2



Suburban – Site Specific Requests *1

- 42 opportunity sites being recommended majority received BEFORE Jan. 17, 2024 (Att. A7.1)
- Key considerations included:
 - Lot size, location within BRT walkshed or near post-secondary institutions, no net loss of existing multi-unit residential, affordable housing & environmental considerations.
 - To enable most sites a new zone under the Suburban Housing Accelerator Plan & LUB was created but some requests addressed through minor changes to existing planning polices and regulations
- 2 SMPS Applications included (MPSA 2023-00484 Main Ave, Halifax & MPSA-2023-00851, 41 Cowie Hill Road)
- NOTE:
 - The requests and our response is depicted in Attachment A7 A7.1 (recommended) and A7.2 (not recommended) generally received before engagement period; Changes can be found in the Suburban Housing Accelerator SMPS and LUB Attachment C3-C4









Suburban – Site Specific Requests *2

- Second set of Site-Specific requests received AFTER Jan. 17, 2024
- Additional 90 submissions, of which approx. 30 may meet HAF project criteria
- Option for Council to direct a 2nd package of opportunity sites using same process as before & bring for Regional Council consideration

NOTE:

- The requests and our response is depicted in Attachment A7 A7.3 and A7.4
- This is not a decision to include now, only a decision to advance forward with a process for these sites – would require engagement and future public hearing





Project Impact – Regulatory Capacity

Regional Centre:

- 20% increase in regulatory capacity in mixed use areas
- Approx. 30,000 units in Mixed-Use Zones
- Approx. 70,000 units overall

Suburban Area:

- Approx. 5,000 units for Opportunity Sites
- Approx. 135,000 units overall



Risks

- **HAF Milestones**: under the CMHC and HRM HAF Agreement require that changes be made to the Centre Plan Area by July 1 2024 and to the Suburban Area by February 2 2025
- Impact on Projects: Delays in process also impact construction season, and delivery of Regional Plan
- **Property Values:** There may be a rise in property values due to an increased anticipation and development opportunities. This is expected to stabilize as housing supply increases over time
- Local Infrastructure: Funding of constraints in local/area water, wastewater, stormwater and transportation infrastructure are the responsibility of the project applicant/developer
- **Services:** HRM will continue to face pressure on its infrastructure and services in both the short and long-term
- **Affordable Housing:** Continues to be significant need for the development of deeply affordable and affordable housing to offset the high demand and high costs associated with housing in HRM

26



NEXT STEPS

First Reading Council Amendments

- April 23, 2024: Council passed First Reading with amendments
- Amendments reflected in the May 21, 2024
 Council Agenda & Notice of Public Hearing



Second Reading Council Amendments

- Council has latitude to make non-substantive changes
- Changes deemed to be substantive would require a second public hearing/process.



What are the next steps?





RECOMMENDATION

Recommendation

That Halifax Regional Council:

- 1. Adopt the proposed amendments to the Regional Municipal Planning Strategy, the Regional Subdivision By-law and applicable secondary municipal planning strategies and land use by-laws, as set out in Attachments B1 to C2, and D1 to E9 of the staff report dated March 27, 2024, as amended by Halifax Regional Council on April 23, 2024.
- 2. Adopt the Suburban Housing Accelerator Secondary Municipal Planning Strategy and Land Use By-law as contained in Attachments C3 and C4 of the staff report dated March 27, 2024, as amended by Halifax Regional Council on April 23, 2024.
- 3. Following the approval of the Suburban Housing Accelerator Secondary Municipal Planning Strategy and Land Use By-law, direct the Chief Administrative Officer to:
- a. Consider amendments to applicable planning documents to enable the Suburban Site Specific Requests listed in Attachment A7, Table A7-3 of the staff report dated March 27, 2024; and
- a. Follow the public participation process set out in section 6(a) of *Public Participation Administrative Order*.



Thank you

www.halifax.ca/haf