

P.O. Box 1749 Halifax, Nova Scotia B3J 3A5 Canada

# Item No. 14.1.1 Halifax and West Community Council December 5, 2023

TO:	Chair and Members of Halifax and West Community Council					
SUBMITTED BY:	- Original Signed -					
	Jacqueline Hamilton, Executive Director of Planning and Development					
DATE:	November 8, 2023					
SUBJECT:	Case # 2023-00191: Development Agreement for Bellarosa Way, Halifax					

#### **ORIGIN**

Application by Brett & Lara Ryan.

#### LEGISLATIVE AUTHORITY

Halifax Regional Municipality Charter (HRM Charter), Part VIII, Planning & Development.

#### **RECOMMENDATION**

It is recommended that Halifax and West Community Council:

- 1. Give notice of motion to consider the proposed development agreement, as set out in Attachment A, to allow a single unit dwelling on a lot that does not abut a public street off Bellarosa Way, Halifax, and schedule a public hearing:
- 2. Approve the proposed development agreement, which shall be substantially of the same form as set out in Attachment A; and
- 3. Require the agreement be signed by the property owner within 120 days, or any extension thereof granted by Council on request of the property owner, from the date of final approval by Council and any other bodies as necessary, including applicable appeal periods, whichever is later; otherwise this approval will be void and obligations arising hereunder shall be at an end.

Community Council Report - 2 - December 5, 2023

#### **BACKGROUND**

Brett & Lara Ryan are applying to build a single unit dwelling on a lot that does not abut a public street. The subject site is located off of Bellarosa Way, an existing travelled way in Halifax that has served multiple dwellings for over 40 years.

Subject Site	PID 00269373 (access over PID 40459992 and 00269290)
Location	Bellarosa Way, Halifax
Regional Plan Designation	Harbour
Community Plan Designation (Map 1)	Low Density Residential (LDR)
Zoning (Map 2)	Holding (H)
Size of Site	1,867 Square Metres
Street Frontage	0 metres
Current Land Use(s)	Vacant
Surrounding Use(s)	Single Unit Dwellings

#### **Proposal Details**

The applicant proposes to build a single unit dwelling on a lot that does not abut a public street, using an existing access and service easement over the abutting property. This proposal is to build a dwelling on the subject site, Lot 2-X2. The proposed dwelling will use an existing well on the neighbouring lot, PID 40459992 (6 and 14 Bellarosa Way), which is under the same ownership. Wells are regulated by Nova Scotia Environment and Climate Change, and the Environment Act does not require private wells to be located on the same lot as the dwelling. A new septic system has been designed to serve the dwelling.

#### **History**

Historically, 6 and 14 Bellarosa Way had three dwellings on it, with a well. The third dwelling was demolished, and there is a Development Permit which enables it to be rebuilt in the same location. The applicant is the property owner of both lots and is pursuing this application with intent to place the third dwelling on its own lot, rather than rebuild it where it was before.

#### **Enabling Policy and LUB Context**

The subject property is within the Low Density Residential Designation of the Halifax Mainland Municipal Planning Strategy (MPS), and the Holding (H) Zone of the Halifax Mainland Land Use By-law (LUB), which allows single unit dwellings. Section 5 of the LUB requires that all lots abut a public street, and the zone requires a minimum of 15.24m (50ft) of frontage. The subject site does not abut a public street, so a permit cannot be issued as-of-right for a single unit dwelling.

However, Section 71 (1) of the LUB enables Council to consider development agreements for residential uses on lots that do not abut a publicly owned and maintained street in accordance with policy 2.12 of the MPS.

#### **COMMUNITY ENGAGEMENT**

The community engagement process is consistent with the intent of the HRM Community Engagement Strategy. The level of community engagement was consultation, achieved through providing information and seeking comments through the HRM website, signage posted on the subject site, and letters mailed to property owners within the notification area. 3 comments were received from neighbouring property owners. The public comments received include the following topics:

- Concern of the proximity of the new septic system to neighbouring wells;
- Concern of the stormwater runoff down slope onto neighbouring properties; and
- Concern of disruption by construction.

Community Council Report - 3 - December 5, 2023

A public hearing must be held by Halifax and West Community Council before they can consider approval of the proposed development agreement. Should Community Council decide to proceed with a public hearing on this application, in addition to the advertisement on the HRM webpage, property owners within the notification area shown on Map 2 will be notified of the hearing by regular mail.

The proposal may potentially impact the abutting residents to this property.

#### DISCUSSION

Staff has reviewed the proposal relative to all relevant policies and advise that it is consistent with the intent of the MPS. Attachment B provides an evaluation of the proposed development agreement in relation to the relevant MPS policies.

#### **Proposed Development Agreement**

Attachment A contains the proposed development agreement for the subject site and the conditions under which the development may occur. The proposed development agreement addresses the following matters:

- Allows the single unit dwelling on the property without frontage on a public street using an existing easement for access; and
- Clarifies the required setback to the lot line facing Bellarosa way as 2.44m (8ft), which would be
  defined as a side yard setback (rather than a front yard setback) under the LUB, because the lot
  line is not facing a public street.

The attached development agreement will permit a single unit dwelling, subject to the controls identified above. Of the matters addressed by the proposed development agreement to satisfy the MPS criteria as shown in Attachment B, the following have been identified for detailed discussion.

#### **Existing Access**

Bellarosa Way is a named, private, shared driveway that has historically served 3 dwellings. Bellarosa Way intersects with another shared driveway, St Cecilia Lane, which serves an additional 2 units. HRM records dating back as far as 1974 show that PID 40459992 (6 and 14 Bellarosa Way) historically had a third dwelling on it, which was torn down and received a development permit to rebuild in 2009. Since acquiring these properties, the applicant has completed work to widen and level Bellarosa Way and St Cecilia Lane. Bellarosa Way and St Cecilia Lane are named shared, privately-owned driveways serving multiple properties under the same ownership. The site will be accessed through Bellarosa Way, which crosses PIDs 40459992 (6 and 14 Bellarosa Way) and 00269290 (12 St. Cecilia Lane). An easement that covers both properties used for access will be registered prior to permit issuance.

#### **Accessory Uses**

This development agreement will allow land uses typical of the Holding Zone, including single unit dwellings and accessory uses, which include secondary and backyard suites, as well as home business uses as permitted in the Holding (H) zone of the LUB. All other adjacent existing homes or lots that abut onto a public street would be permitted to have these accessory uses as well.

#### **History**

Since this application was initially submitted, the applicant obtained a parcel of land from an adjacent property that they have added to the subject site, to increase the lot area. This parcel addition creates further separation between the proposed use (and corresponding septic system) and neighbouring properties. The subdivision process has been completed and the plan has been approved, included as Attachment C.

#### **Land Use Compatibility**

The proposed use is for a single unit dwelling which is the same use as the surrounding community. The use will therefore be compatible with surrounding neighbourhood and will not be obtrusive.

Bellarosa Way, Halifax

Community Council Report - 4 - December 5, 2023

#### **Priorities Plans**

In accordance with Policy G-14A of the Halifax Regional Plan, this planning application was assessed against the objectives, policies and actions of the priorities plans, inclusive of the Integrated Mobility Plan, the Halifax Green Network Plan, HalifACT, and Halifax's Inclusive Economic Strategy 2022-2027. While these priority plans often contain policies which were originally intended to apply at a regional level and inform the development of Municipal Planning Strategy policies, there are still components of each plan which can and should be considered on a site-by-site basis. Where conflict between MPS policy and priority plan policy exists, staff must weigh the specificity, age, and intent of each policy, and consider how they would be applied to a specific geographic context. In this case, the proposed development does not conflict with any specific objectives, policies or actions of the priorities plans.

#### Conclusion

Staff have reviewed the proposal in terms of all relevant policy criteria and advise that the proposal is reasonably consistent with the intent of the MPS. The proposed dwelling will not result in a change in character of the area, and represents a negligible increase in density in the area that has existed historically, and the proposed use is compatible with the surrounding neighbourhood. Therefore, staff recommend that the Halifax and West Community Council approve the proposed development agreement.

#### FINANCIAL IMPLICATIONS

The applicant will be responsible for all costs, expenses, liabilities and obligations imposed under or incurred in order to satisfy the terms of this proposed development agreement. The administration of the proposed development agreement can be carried out within the approved 2023-2024 operating budget for Planning and Development.

#### **RISK CONSIDERATION**

There are no significant risks associated with the recommendations contained within this report. This application may be considered under existing MPS policies. Community Council has the discretion to make decisions that are consistent with the MPS, and such decisions may be appealed to the N.S. Utility and Review Board. Information concerning risks and other implications of adopting the proposed development agreement are contained within the Discussion section of this report.

#### **ENVIRONMENTAL IMPLICATIONS**

No environmental implications are identified.

#### **ALTERNATIVES**

- Halifax and West Community Council may choose to approve the proposed development agreement subject to modifications. Such modifications may require further negotiation with the applicant and may require a supplementary report or another public hearing. A decision of Council to approve this development agreement is appealable to the N.S. Utility & Review Board as per Section 262 of the HRM Charter.
- 2. Halifax and West Community Council may choose to refuse the proposed development agreement, and in doing so, must provide reasons why the proposed agreement does not reasonably carry out the intent of the MPS. A decision of Council to refuse the proposed development agreement is appealable to the N.S. Utility & Review Board as per Section 262 of the *HRM Charter*.

Case #2023-00191: Development Agreement

Bellarosa Way, Halifax

Community Council Report - 5 - December 5, 2023

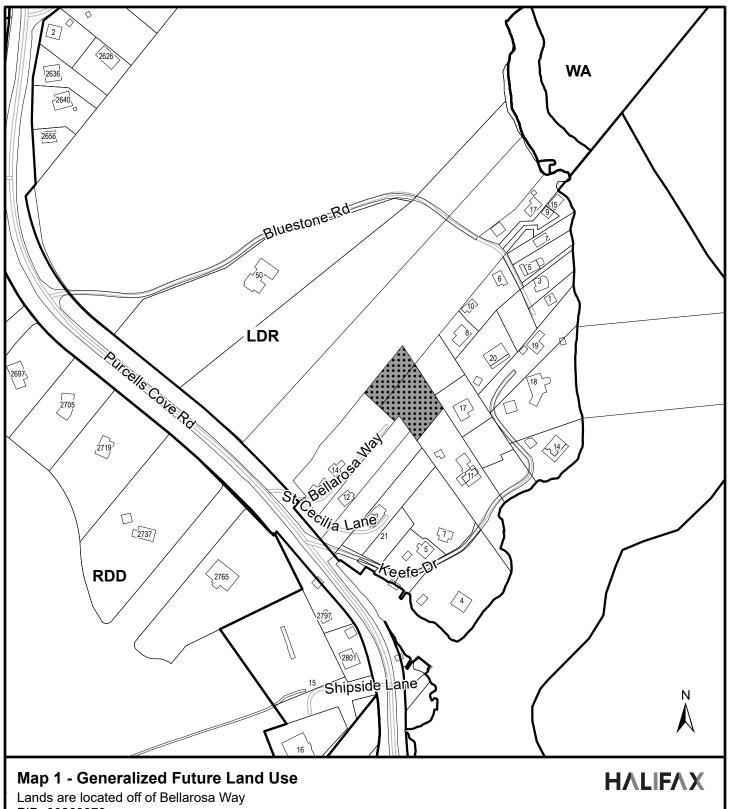
#### **ATTACHMENTS**

Map 1: Generalized Future Land Use Map 2: Zoning and Notification Area

Attachment A: Proposed Development Agreement Attachment B: Review of Relevant MPS Policies Attachment C: Registered Subdivision Plan

A copy of this report can be obtained online at  $\underline{\text{halifax.ca}}$  or by contacting the Office of the Municipal Clerk at 902.490.4210.

Report Prepared by: Alyson Dobrota, Planner II, 782-640-6189



PID: 00269373

#### Designation

Subject Property

RDD Residential Development District LDR Low Density Residential

WA Water Access

0 40 80 m

This map is an unofficial reproduction of a portion of the Generalized Future Land Use Map for the plan area indicated.

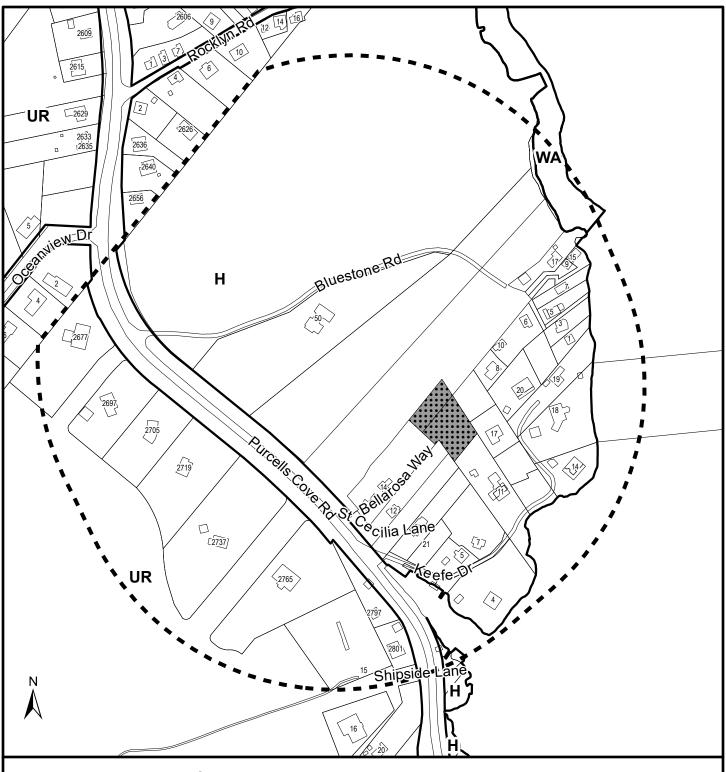
The accuracy of any representation on this plan is not guaranteed.

Halifax Mainland By-Law Area

25 October 2023

Case 2023-00191

T:\work\planning\SER\_Group\SER\_CasesVariances\2023-00191\Maps\_Plans\ (FO)



### Map 2 - Zoning and Notification Area

Lands are located off of Bellarosa Way

# HΛLIFΛX

• • • • •

Subject Property



Area of Notification

Zone

H Holding UR Urban Reserve

WA Water Access

0 40 80 m

This map is an unofficial reproduction of a portion of the Zoning Map for the plan area indicated.

The accuracy of any representation on this plan is not guaranteed.

Halifax Mainland By-Law Area 25 October 2023

Case 2023-00191

T:\work\planning\SER\_Group\SER\_CasesVariances\2023-00191\Maps\_Plans\ (FO)

#### Attachment A - Proposed Development Agreement

THIS AGREEMENT made this day of [Insert Month], 20

BETWEEN:

#### **BRETT RYAN AND LARA RYAN**

an individual, in the Halifax Regional Municipality, in the Province of Nova Scotia, (hereinafter called the "Developer")

OF THE FIRST PART

- and -

**HALIFAX REGIONAL MUNICIPALITY**, a municipal body corporate, in the Province of Nova Scotia (hereinafter called the "Municipality")

OF THE SECOND PART

**WHEREAS** the Developer is the registered owner of certain lands located at Bellarosa Way, Halifax, PID 00269373 and which said lands are more particularly described in Schedule A hereto (hereinafter called the "Lands");

**AND WHEREAS** access to the Lands from Purcells Cove Road is over PIDs 40459992, 41501214, and 00269290.

**AND WHEREAS** the Developer has requested that the Municipality enter into a Development Agreement to allow for a single unit dwelling on the Lands which is a lot with no public road frontage pursuant to the provisions of the *Halifax Regional Municipality Charter* and pursuant to Policy 2.12 of the Halifax Mainland Municipal Planning Strategy and Section 71(1) of the Halifax Mainland Land Use By-law.

**AND WHEREAS** the Halifax and West Community Council approved this request at a meeting held on [Insert - Date], referenced as Municipal Case 2023-00191.

**THEREFORE**, in consideration of the benefits accrued to each party from the covenants herein contained, the Parties agree as follows:

\_\_\_\_\_

#### PART 1: GENERAL REQUIREMENTS AND ADMINISTRATION

#### 1.1 Applicability of Agreement

1.1.1 The Developer agrees that the Lands shall be developed and used only in accordance with and subject to the terms and conditions of this Agreement.

#### 1.2 Applicability of Land Use By-law and Subdivision By-law

- 1.2.1 Except as otherwise provided for herein, the development, use and subdivision of the Lands shall comply with the requirements of the applicable Land Use By-law and the Regional Subdivision By-law, as amended from time to time.
- 1.2.2 Variance applications enabled under Section 250 of the *Halifax Regional Municipality Charter* shall be permitted.

#### 1.3 Applicability of Other By-laws, Statutes and Regulations

- 1.3.1 Further to Section 1.2, nothing in this Agreement shall exempt or be taken to exempt the Developer, lot owner or any other person from complying with the requirements of any by-law of the Municipality applicable to the Lands (other than the Land Use By-law to the extent varied by this Agreement), or any statute or regulation of the Provincial/Federal Government and the Developer or Lot Owner agree(s) to observe and comply with all such laws, by-laws and regulations, as may be amended from time to time, in connection with the development and use of the Lands.
- 1.3.2 The Developer shall be responsible for securing all applicable approvals associated with the on-site and off-site servicing systems required to accommodate the development, including but not limited to sanitary sewer system, water supply system, stormwater sewer and drainage system, and utilities. Such approvals shall be obtained in accordance with all applicable by-laws, standards, policies, and regulations of the Municipality and other approval agencies. All costs associated with the supply and installation of all servicing systems and utilities shall be the responsibility of the Developer. All design drawings and information shall be certified by a Professional Engineer or appropriate professional as required by this Agreement or other approval agencies.

#### 1.4 Conflict

- 1.4.1 Where the provisions of this Agreement conflict with those of any by-law of the Municipality applicable to the Lands (other than the Land Use By-law to the extent varied by this Agreement) or any provincial or federal statute or regulation, the higher or more stringent requirements shall prevail.
- 1.4.2 Where the written text of this Agreement conflicts with information provided in the Schedules attached to this Agreement, the written text of this Agreement shall prevail.

#### 1.5 Costs, Expenses, Liabilities and Obligations

1.5.1 The Developer shall be responsible for all costs, expenses, liabilities and obligations imposed under or incurred in order to satisfy the terms of this Agreement and all Federal, Provincial and Municipal laws, by-laws, regulations and codes applicable to the Lands.

#### 1.6 Provisions Severable

1.6.1 The provisions of this Agreement are severable from one another and the invalidity or unenforceability of one provision shall not affect the validity or enforceability of any other provision.

#### 1.7 Lands

1.7.1 The Developer hereby represents and warrants to the Municipality that the Developer is the owner of the Lands and that all owners of the Lands have entered into this Agreement.

#### **PART 2: DEFINITIONS**

#### 2.1 Words Not Defined Under this Agreement

2.1.1 All words unless otherwise specifically defined herein shall be as defined in the applicable Land Use By-law and Subdivision By-law, if not defined in these documents their customary meaning shall apply.

#### PART 3: USE OF LANDS, SUBDIVISION AND DEVELOPMENT PROVISIONS

#### 3.1 Schedules

3.1.1 The Developer shall develop the Lands in a manner, which, in the opinion of the Development Officer, conforms with the following Schedules attached to this Agreement and filed in the Halifax Regional Municipality as Case Number 2023-00191.

Schedule A Legal Description of the Lands(s)

#### 3.2 Requirements Prior to Approval

- 3.2.1 Prior to the issuance of a Development Permit, the Developer shall provide the following to the Development Officer, unless otherwise permitted by the Development Officer:
  - (a) A site plan demonstrating the requirements for access and parking as outlined in Section 3.5.1 of this Agreement and the applicable land use by-law are satisfied.
  - (b) Confirmation that all necessary easements are registered with the Land Registry Office as outlined in section 3.5.2.
- 3.2.2 Notwithstanding any other provision of this Agreement, the Developer shall not occupy or use the Lands for any of the uses permitted by this Agreement unless an Occupancy Permit has been issued by the Municipality. No Occupancy Permit shall be issued by the Municipality unless and until the Developer has complied with all applicable provisions of this Agreement and the Land Use By-law (except to the extent that the provisions of the Land Use By-law are varied by this Agreement) and with the terms and conditions of all permits, licenses, and approvals required to be obtained by the Developer pursuant to this Agreement.

#### 3.3 General Description of Land Use

3.3.1 The use(s) of the Lands permitted by this Agreement are a Single Unit Dwelling and associated Accessory Uses.

3.3.2 The Development Officer may permit unenclosed structures attached to a main building such as verandas, decks, porches, steps, and mobility disabled ramps to be located within the required minimum front, side and rear yards in conformance with the provisions of the Halifax Mainland Land Use Bylaw, as amended from time to time.

#### 3.4 Building Siting

- 3.4.1 The siting of the Single Unit Dwelling and Accessory Uses shall be in conformance with the Holding Zone (H Zone), as amended from time to time with the exception of the following:
  - a) The minimum required lot frontage shall be reduced to zero metres.
  - b) Section 5 of the Halifax Mainland Land Use By-law shall be waived.
  - c) The Single Unit Dwelling shall be a minimum of 2.44 metres (8 feet) from the lot line facing Bellarosa Way. A maximum of 33% of the yard between the main building and the lot line facing Bellarosa Way shall be used for vehicular access, manoeuvring, and parking.
  - d) A minimum of 67% of the yard between the main building and lot line facing Bellarosa Way shall be landscaped.

#### 3.5 Access

- 3.5.1 The access driveway shall meet the following requirements:
  - (a) The driveway, in its entire length to Purcells Cove Road, shall have a clear width not less than 6 metres (19.6 feet), unless it can be shown that lesser widths are satisfactory.
  - (b) The driveway shall be designed to support the expected loads imposed by firefighting equipment and be surfaced with material designed to permit accessibility under all climatic conditions.
  - (c) The driveway shall have an overhead clearance not less than 5 metres (16.4 feet).
- 3.5.2 It is the responsibility of the Developer to convey and register all required service easements and rights-of-way to access the Lands.

#### 3.6 Maintenance

- 3.6.1 The Developer shall maintain and keep in good repair all portions of the development on the Lands, including but not limited to, the exterior of the building, fencing, walkways, recreational amenities, parking areas and driveways, and the maintenance of all landscaping including the replacement of damaged or dead plant stock, trimming and litter control, garbage removal and snow and ice control, salting of walkways and driveways.
- 3.6.2 All disturbed areas of the Lands shall be reinstated to original condition or better.

#### 3.7 Subdivision

3.7.1 Subdivision of the Lands shall not be permitted.

#### PART 4: STREETS AND MUNICIPAL SERVICES

#### 4.1 General Provisions

4.1.1 All design and construction of primary and secondary service systems shall satisfy the most current edition of the Municipal Design Guidelines and Halifax Water Design and Construction Specifications (if applicable) unless otherwise provided for in this Agreement and shall receive written approval from the Development Engineering prior to undertaking the work.

#### 4.2 Off-Site Disturbance

4.2.1 Any disturbance to existing off-site infrastructure resulting from the development, including but not limited to, streets, sidewalks, curbs and gutters, street trees, landscaped areas and utilities, shall be the responsibility of the Developer, and shall be reinstated, removed, replaced or relocated by the Developer as directed by the Development Officer, in consultation with the Development Engineer.

#### 4.3 On-Site Sanitary System

4.3.1 The Lands shall be serviced through privately owned and operated sewer systems. The Developer agrees to have prepared by a qualified professional and submitted to the Municipality, the NS Department of the Environment and Climate Change and any other relevant agency, a design for all private sewer systems. No Development Permit shall be issued prior to receiving a copy of all permits, licences, and approvals required by the NS Department of the Environment and Climate Change respecting the design, installation, construction of the on-site sewer system.

#### **PART 5: AMENDMENTS**

#### 5.1 Non-Substantive Amendments

- 5.1.1 The following items are considered by both parties to be not substantive and may be amended in a matter consistent with the *Halifax Regional Municipality Charter*:
  - (a) The granting of an extension to the date of commencement of construction as identified in Section 5.5 of this Agreement; and
  - (b) The granting of an extension to the length of time for the completion of the development as identified in Section 5.6.3 of this Agreement.

#### 5.2 Substantive Amendments

5.2.1 Amendments to any matters not identified under Section 5.1 shall be deemed substantive and may only be amended in accordance with the approval requirements of the *Halifax Regional Municipality Charter*.

#### REGISTRATION, EFFECT OF CONVEYANCES AND DISCHARGE

#### 5.3 Registration

5.3.1 A copy of this Agreement and every amendment or discharge of this Agreement shall be recorded at the Registry of Deeds or Land Registry Office at Halifax, Nova Scotia and the Developer shall incur all costs in recording such documents.

#### 5.4 Subsequent Owners

- 5.4.1 This Agreement shall be binding upon the parties hereto, their heirs, successors, assigns, mortgagees, lessees and all subsequent owners, and shall run with the Lands which are the subject of this Agreement until this Agreement is discharged by the Chief Administrative Officer for the Municipality.
- 5.4.2 Upon the transfer of title to any lot(s), the subsequent owner(s) thereof shall observe and perform the terms and conditions of this Agreement to the extent applicable to the lot(s).

#### 5.5 Commencement of Development

- 5.5.1 In the event that development on the Lands has not commenced within five (5) years from the date of registration of this Agreement at the Registry of Deeds or Land Registry Office, as indicated herein, the Lands shall conform with the provisions of the Land Use By-law.
- 5.5.2 For the purpose of this section, commencement of development shall mean issuance of a Building Permit.
- 5.5.3 For the purpose of this section, Council may consider granting an extension of the commencement of development time period through a resolution under Section 5.1.1, if the Municipality receives a written request from the Developer at least sixty (60) calendar days prior to the expiry of the commencement of development time period.

#### 5.6 Completion of Development

- 5.6.1 Upon the completion of the whole development, the Municipality may review this Agreement, in whole or in part, and may:
  - (a) retain the Agreement in its present form;
  - (b) negotiate a new Agreement;
  - (c) discharge this Agreement; or
  - (d) discharge this Agreement and apply appropriate zoning pursuant to the applicable Municipal Planning Strategy and Land Use By law, as may be amended from time to time.
- 5.6.2 For the purpose of this section, completion of development shall mean issuance of an occupancy permit.
- 5.6.3 In the event that development on the Lands has not been completed within seven (7) years from the date of registration of this Agreement at the Registry of Deeds or Land Registry Office, as indicated herein, the Lands shall conform with the provisions of the Land Use By-law.

#### 5.7 Discharge of Agreement

- 5.7.1 If the Developer fails to complete the development after seven (7) years from the date of execution of this Agreement, the Municipality may review this Agreement, in whole or in part, and may:
  - (a) retain the Agreement in its present form;
  - (b) negotiate a new Agreement; or
  - (c) discharge this Agreement.

#### PART 6: ENFORCEMENT AND RIGHTS AND REMEDIES ON DEFAULT

#### 6.1 Enforcement

6.2 The Developer agrees that any officer appointed by the Municipality to enforce this Agreement shall be granted access onto the Lands during all reasonable hours without obtaining consent of the Developer. The Developer further agrees that, upon receiving written notification from an officer of the Municipality to inspect the interior of any building located on the Lands, the Developer agrees to allow for such an inspection during any reasonable hour within twenty-four hours of receiving such a request.

#### 6.3 Failure to Comply

- 6.3.1 If the Developer fails to observe or perform any condition of this Agreement after the Municipality has given the Developer thirty (30) days written notice of the failure or default, then in each such case:
  - (a) The Municipality shall be entitled to apply to any court of competent jurisdiction for injunctive relief including an order prohibiting the Developer from continuing such default and the Developer hereby submits to the jurisdiction of such Court and waives any defence based upon the allegation that damages would be an adequate remedy;
  - (b) The Municipality may enter onto the Lands and perform any of the covenants contained in this Agreement or take such remedial action as is considered necessary to correct a breach of the Agreement, whereupon all reasonable expenses whether arising out of the entry onto the Lands or from the performance of the covenants or remedial action, shall be a first lien on the Lands and be shown on any tax certificate issued under the Assessment Act;
  - (c) The Municipality may by resolution discharge this Agreement whereupon this Agreement shall have no further force or effect and henceforth the development of the Lands shall conform with the provisions of the Land Use By-law; or
  - (d) In addition to the above remedies, the Municipality reserves the right to pursue any other remedy under the *Halifax Regional Municipality Charter* or Common Law in order to ensure compliance with this Agreement.

**IN WITNESS WHEREAS** the said parties to these presents have hereunto set their hands and affixed their seals the day and year first above written.

<b>SIGNED, SEALED AND DELIVERED</b> in the presence of:	(Insert Registered Owner Name)
Witness	Per:
	Print Position:
	Date Signed:
	=======================================
	HALIFAX REGIONAL MUNICIPALITY
<b>SIGNED, DELIVERED AND ATTESTED</b> to by the proper signing officers of Halifax Regional Municipality, duly authorized in that behalf, in the presence of:	
Witness	Per:
	Date signed:
Witness	Per: MUNICIPAL CLERK
	Date signed:

# PROVINCE OF NOVA SCOTIA COUNTY OF HALIFAX

On this					day o	f	_, A.D. 2	20	_, be	efore n	າe, th	e sul	oscrib	er pe	ersona	ılly ca	me
and ap	peared						a sub	scribi	ng ι	witness	s to	the f	orego	ing i	indent	ure v	vho
			me	duly	sworn,	made	oath	and	said	d tha	t						,
		•		-	of the	parties	thereto	, signe	ed, s	sealed	and	deliv	ered t	he s	ame i	n his/	her
presend	e.				_												
										A Co	ommi	ssior	er of	the S	Suprer	ne Co	ourt
															of Nov	/a Sco	otia
PROVI				COTIA	4												
COUNT	YOFF	IALI	FAX														
On this					dovid	·t	۸ ۵	20	ha	fore m	o th	a auk	oorib	or no	roona	م برال	<b></b> .
ond one					day d	ار +۱	_, A.D.	2U oribino	_, be	nore m	e, m	e sur	oina i	er pe	HSONA turo M	illy ca	ine
					l soid th												
					l said th the sam												
presend		cipai	iity, Si	gneu	ille Saill	e anu a	allixeu t	ne se	ai Oi	i lile S	aiu iv	iuiiic	panty	uiei	eto III	1115/	Hei
presenc	æ.																
									-	A Co	omm	ssion	er of	the S	Suprer	ne Co	ourt
										, ( 0 (	J				of Nov		

#### Attachment B - Review of Relevant MPS Policies

Attachment B – Review of Relevant MPS Policies							
Halifax Municipal Planning Strategy							
CITY-WIDE POLICIES							
Part 2: Residential Environments							
Policy	Staff Comment						
Policy 2.1 Residential development to accommodate future growth in the City should occur both on the Peninsula and on the Mainland, and should be related to the adequacy of existing or presently budgeted services.	The development is located in the Mainland South Secondary Plan Area. The proposed development can be serviced with on-site systems. The proposed development of a single unit dwelling is in a location with other single unit dwellings; an established residential development area.						
Policy 2.2 The integrity of existing residential neighbourhoods shall be maintained by requiring that any new development which would differ in use or intensity of use from the present neighbourhood development pattern be related to the needs or characteristics of the neighbourhood and this shall be accomplished by Implementation Policies 3.1 and 3.2 as appropriate.	Policy 3.1 – Repealed Policy 3.2 – Repealed  Not applicable. The integrity and use of the existing residential neighbourhood is not impacted by this development. The proposed use, a single unit dwelling, is consistent with the surrounding uses and maintains the existing residential built form.						
Policy 2.4  Because the differences between residential areas contribute to the richness of Halifax as a city, and because different neighbourhoods exhibit different characteristics through such things as their location, scale, and housing age and type, and in order to promote neighbourhood stability and to ensure different types of residential areas and a variety of choices for its citizens, the City encourages the retention of the existing residential character of predominantly stable neighbourhoods, and will seek to ensure that any change it can control will be compatible with these neighbourhoods.	The proposed development retains the existing residential pattern in the area. The applicant has identified that the lot size is sufficient for the proposed use (single unit dwelling). The proposed use is compatible with the existing neighbourhood.						
Policy 2.6 The development of vacant land, or of land no longer used for industrial or institutional purposes within existing residential neighbourhoods shall be at a scale and for uses compatible with these neighbourhoods,	Policy 3.1 – Repealed Policy 3.2 – Repealed The proposed use is compatible with existing residential neighbourhood. As described in						

in accordance with this Plan and this shall be accomplished by Implementation Policies 3.1 and 3.2 as appropriate.

staff comments relating to policy 2.2, the scale of the proposed development is consistent with the existing character of the neighbourhood, and therefore, the intent of this policy is met.

#### Policy 2.7

The City should permit the redevelopment of portions of existing neighbourhoods only at a scale compatible with those neighbourhoods. The City should attempt to preclude massive redevelopment of neighbourhood housing stock and dislocations of residents by encouraging infill housing and rehabilitation. The City should prevent large and socially unjustifiable neighbourhood dislocations and should ensure change processes that are manageable and acceptable to the residents. The intent of this policy, including the manageability and acceptability of change processes, shall be accomplished by Implementation Policies 3.1 and 3.2 as appropriate.

Policy 3.1 – Repealed Policy 3.2 – Repealed

The proposed development is the development of a single unit dwelling in replacement of an old single unit dwelling that has been torn down on an adjacent lot. The new development will preserve the density of the existing residential neighbourhood; therefore, the intent of this policy is met.

#### Policy 2.8

The City shall foster the provision of housing for people with different income levels in all neighbourhoods, in ways which are compatible with these neighbourhoods. In so doing, the City will pay particular attention to those groups which have special needs (for example, those groups which require subsidized housing, senior citizens, and the handicapped).

The proposal is for a single unit dwelling which would not be specifically provided to people with different income levels or needs. However, the applicant has noted that the remainder of the dwellings which they own on the lands adjacent to the subject site have been retained to provide affordable housing to tenants.

The intent of this application is for the Development Agreement to allow either a secondary or backyard suite on the lot. This option is generally available to single unit dwellings in all zones in HRM.

#### Policy 2.10

For low and medium density residential uses, controls for landscaping, parking and driveways shall ensure that the front yard is primarily landscaped. The space devoted to a driveway and parking space shall be regulated to ensure that vehicles do not encroach on sidewalks.

The applicant has completed landscaping work to improve the access, flow of stormwater, and general aesthetic on the lands on Bellarosa Way and St. Cecilia Lane, leading to the subject site. The work done on the property and surrounding lands to date has included ground levelling, the addition of retaining walls, and gardens. The controls

#### Policy 2.12

Council may permit, by development agreement, new residential uses on lots which do not abut a city owned or maintained street. In considering such proposals, Council shall not approve such a development unless: (i) the proposed use is permitted by the zoning by-law;

- (ii) the lot was in existence prior to the adoption of this provision;
- (iii) the lot can be adequately serviced by municipal water or sewer or, where permitted by the by-law, an acceptable well and septic system;
- (iv) the development complies with all other requirements of the by-law with the exception that Council may consider modification to the frontage, area, setback and coverage requirements in accordance with the policies of the plan;
- (v) the lot abuts an existing recognized travelled way and that the said travelled way provides reasonable passage of motor vehicles, especially emergency apparatus and police protection;
- (vi) the location and setback of the proposed dwelling does not adversely affect adjacent uses or watercourses, including the North West Arm.

within the H zone for single unit dwellings are sufficient for the proposed use.

The intent of this policy is met based on the following criteria:

- (i) The proposed use is permitted in the underlying zone (H)
- (ii) The lot exists since 1949, which is prior to the adoption of policy 2.12. (1978). A boundary alteration to add lot area to the parcel does not change the area of land date. The lot was in existence prior to the policy, and a boundary alteration to make the lot larger is an improvement. Therefore, the intent of the policy criteria is met.
- (iii) Development of the site is required to meet all requirements from NS Environment and Climate Change for on-site sewage and water services. Documentation submitted confirms that on-site services can be provided.
- (iv) All other requirements of the by-law can be met with the proposed development. The only requirement that must be modified through this development agreement is the road frontage requirement.
- (v) The travelled way (Bellarosa Way) has existed for over 30 years. The travelled way has since been expanded and repaired and can adequately serve emergency vehicles The existing travelled way historically extended to the rear of the lot, where a dwelling was located near the rear lot line. Due to the orientation of the third dwelling that was historically on site, the driveway could not have directly abutted the subject site. However, the subject site has always directly abutted the property where the existing travelled way has been present.
- (vi) The development does not affect the North West Arm, and there are no surrounding watercourses. The only surrounding uses are other low-density residential uses, which are compatible with the proposed use.

Policy	$2.12^{2}$
The de	avelor

The development agreement requirements of section 2.12 shall not apply to any lot zoned Urban Reserve and subdivided pursuant to section 38 of the Subdivision By-law and a development permit may be granted provided that the development conforms with all other applicable requirements of this By-law. (RC-Jun 25/14; E-Oct 18/14)

#### Not Applicable.

The subject site is not zoned Urban Reserve.

#### **PART 9: TRANSPORTATION**

**Staff Comment Policy** Policy 9.4 No new access points are being created as a The transportation system within residential result of this planning application. The neighbourhoods should favour pedestrian density is not proposed to increase, so the movement and discourage vehicular through impact on the existing driveways, private traffic in both new and existing roads, and access to Purcell's Cove Road, is neighbourhoods. A pedestrian system that deemed to be minimal. No vehicular through utilizes neighbourhood streets and paths to traffic will be created as a result of this link the residents with the commercial and proposal. Therefore, the intent of this policy is school functions serving the area will be met. encouraged.

IMPLEMENTATION POLICIES						
Policy	Staff Comment					
Policy 3.1.1 The City shall review all applications to amend the zoning by-laws or the zoning map in such areas for conformity with the policies of this Plan with particular regard in residential areas to Section II, Policy 2.4.	The application of this policy is consistent with Policy 2.4 (see 2.4 above).					

Halifax Regional Municipal Planning Strategy (Regional Plan)

**5.3.4 HALIFAX HARBOUR DESIGNATION** 

#### Policy EC-14

When considering an amendment to secondary planning strategies, land use by-laws or development agreements to permit new residential development in proximity to harbour related industrial uses, consideration shall be given to the potential for nuisances and compatibility issues and the importance to HRM in protecting the viability of the marine related industrial uses

The subject site is in the Harbour Designation of the Regional Plan. However, the proposed development of a single unit dwelling on a lot without road frontage will have minimal impact on any harbour-related industrial uses. The impact would be similar to that of the existing residential development in the area. There is no marine related industrial use adjacent to the subject site, therefore the potential for nuisances or compatibility issues is negligible.

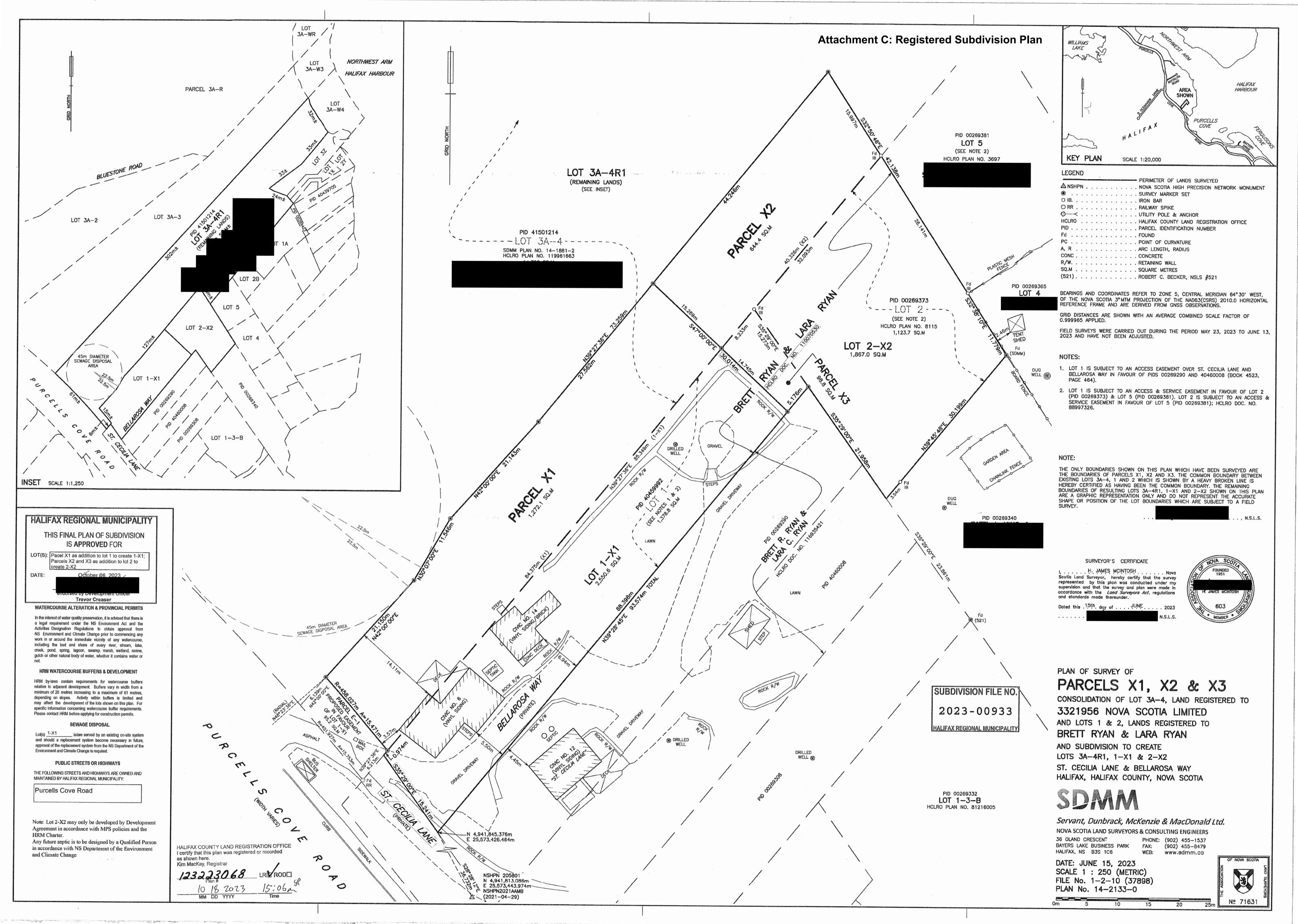
#### Policy G-14A

In considering development agreements or amendments to development agreements, or any proposed amendments to the Regional Plan, secondary planning strategies, or land use by-laws, in addition to the policies of this Plan, HRM shall consider the objectives, policies and actions of the priorities plans approved by Regional Council since 2014, including:

- (a) The Integrated Mobility Plan;
- (b) Halifax Green Network Plan:
- (c) HalifACT;
- (d) Halifax's Inclusive Economic Strategy 2022-2027; and
- (e) any other priority plan approved by Regional Council while this policy is in effect.

(b) Halifax Green Network Plan: the subject site is not within any essential wildlife corridors or areas of high environmental value on Map 5: Green Network Ecology.

The objectives, policies, and actions in the other Priorities Plans outlined in policy G-14A will otherwise not be affected by this proposal.



## Form 28

# Purpose: to record a non-enabling document in a parcel register

For Office Use

Registration District:		HALIFAX COUNTY					
Submitter's User Number:		2757					
Submitter's Name:			HFX REGI	ONAL MUN - DAR	MOU	тн	
	ice that the a			ent relates to the fo ition Act	llowing	3	
PID: 2693	373	PID: 404	59992	PID: 41501214			
_	I file numbe		l registratio	on file number (inse	rt file	number used when PIDs were originally assigned during	
n the ma	itter of the re	cording of	f the followin	ng non-enabling instru	ment (	select one):	
×	plan			.g	,		
]	boundary lir	ne agree	ment				
	instrument of	of subdiv	ision				
_	statutory declaration regarding de facto consolidation						
_	condominium declaration						
_	initial condominium bylaws						
	condominium plan						
	repeal of su		ı				
_	termination				b		
_ 	other (speci	ify)					
		• /	owner (inser	rt name): Bret Ryan	and L	ara Ryan	
			,	cation Application ma			
Dated at I	Halifax, in the	e County	of <b>NS</b> , Provi	nce of Nova Scotia, <b>C</b>	ct 06	2023.	
				Sig	nature	of applicant/municipal official/owner/agent	
				N	ame:	Trevor Creaser	
				Add	ress:	5251 Duke Street, Halifax, NS B3J 3A5	
				Ph	one:	9024761591	
				E	mail:	westreg@halifax.ca	
					Fax:	902-490-4645	