# Development of the Former Nova Scotia Home for Colored Children

An Application by Akoma Holdings Inc.

Presentation by Stephanie Salloum, Planner

October 21, 2020



### Acknowledgements



We are in the Mi'kmaq District of Sipekne'katik, the ancestral and traditional lands of the Mi'kmaq people. We are in the Decade for People of African Descent



#### **Special Thanks**

Akoma Board

#### VOICES

Victims of Institutionalized Child Exploitation Society

#### **AUBA**

African United Baptist Association of Nova Scotia

#### **ANSDPAD**

Nova Scotia Decade for People of African Descent



### Why are we here?

 Share information about Akoma Holdings' proposal

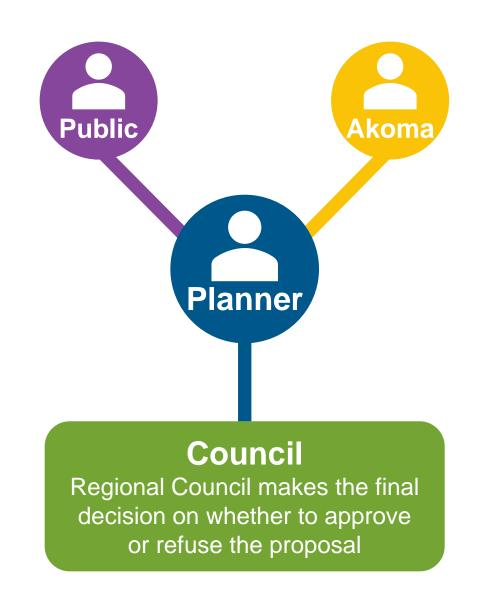
 Listen and collect your questions, ideas, concerns, comments and feedback on the proposal



Feedback provided tonight will inform the process and will form part of the public record. No decisions will be made tonight.

### The HRM Planner's Job

- Manage the application through the planning process
- Respond to questions, comments or concerns from the applicant and general public
- Draft reports, negotiate with the applicant and make recommendation to Regional Council

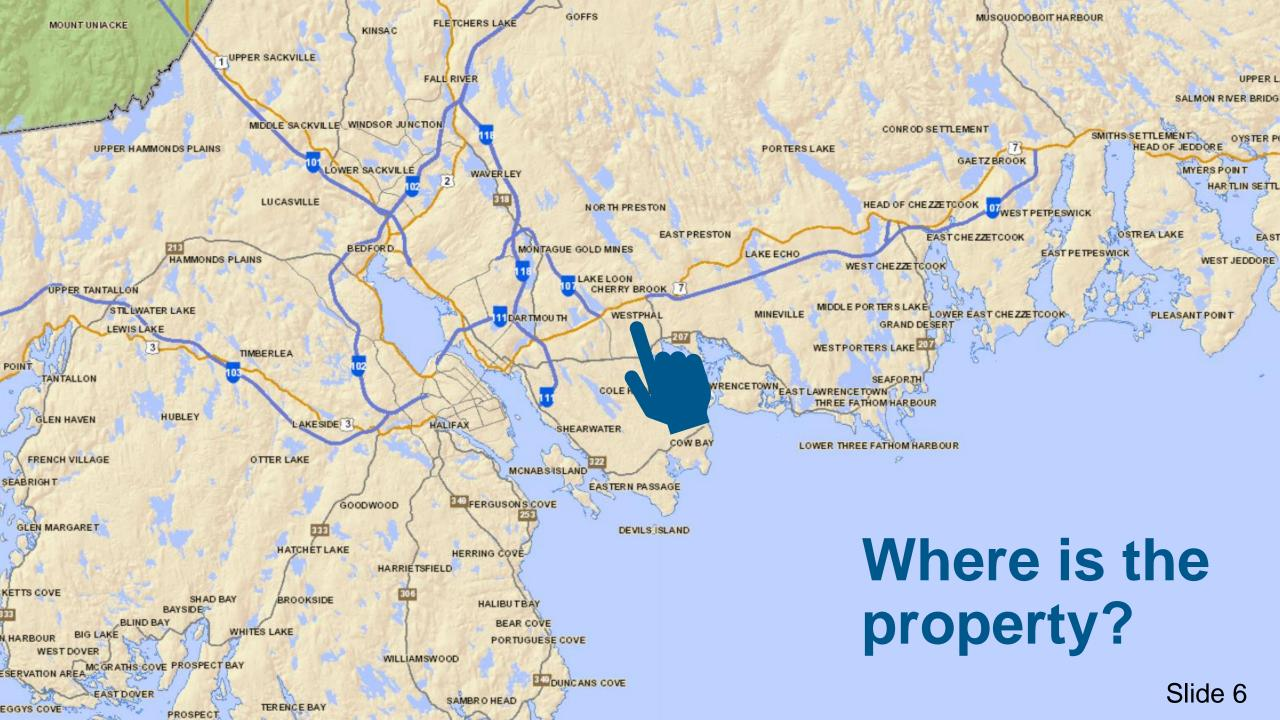


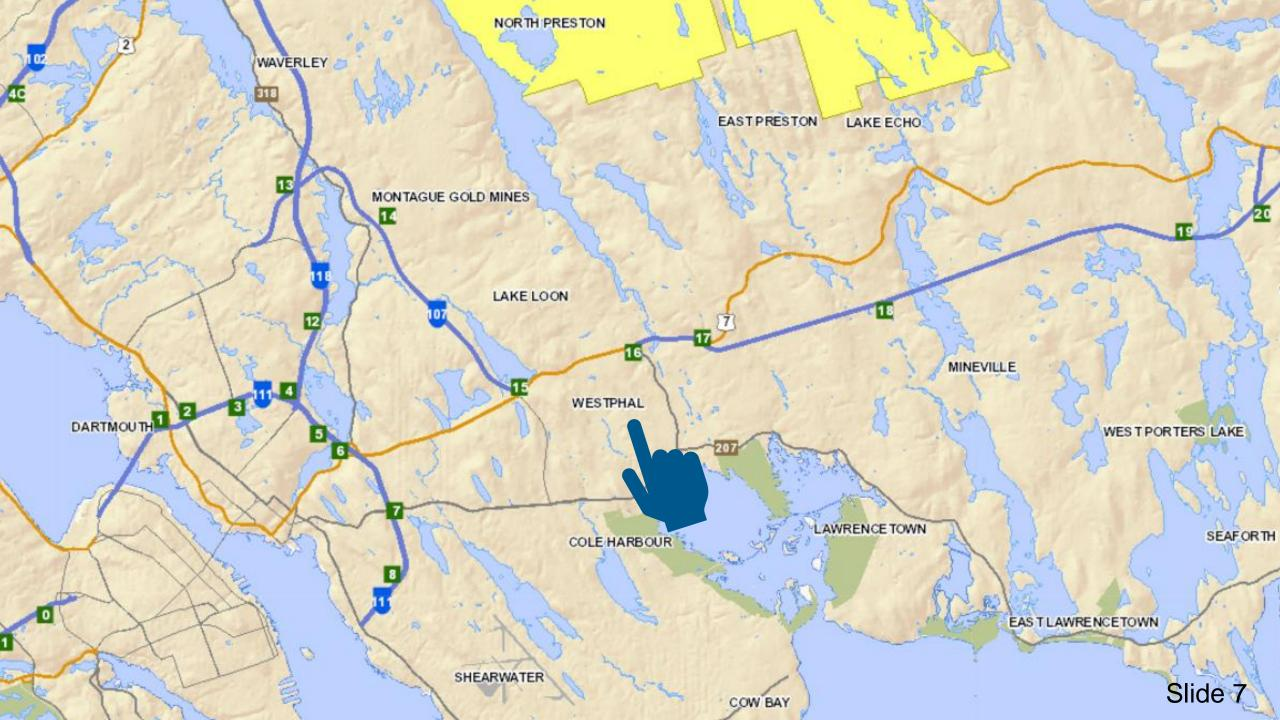
### Applicant Proposal

Applicant: Akoma Holdings Inc.

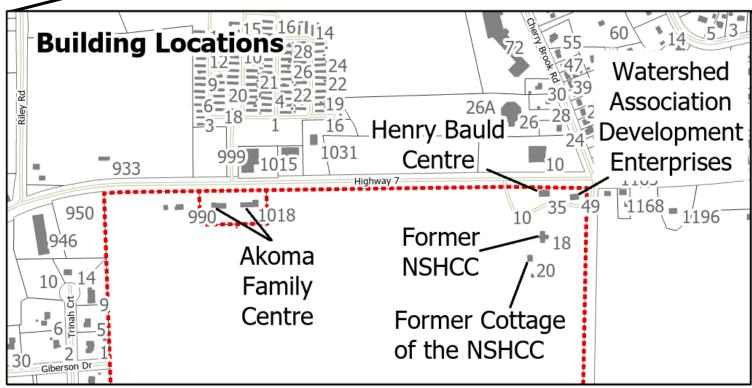
Location: Highway #7, Westphal

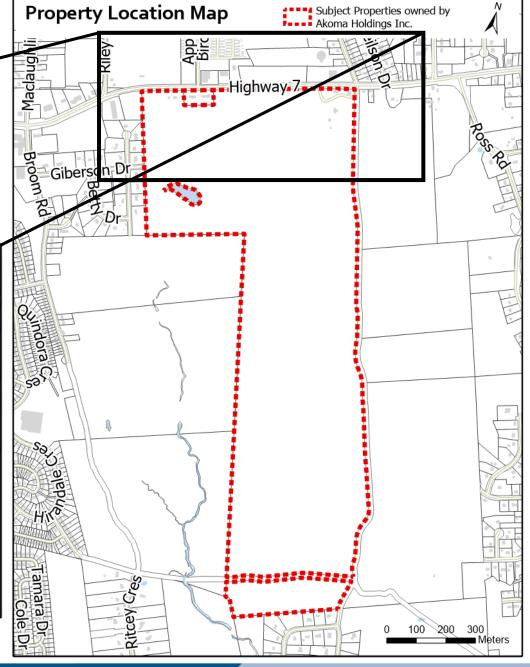
Proposal: To enable a mix of housing, economic and recreational opportunities for the community at the former Nova Scotia Home for Colored Children property.





Existing Buildings on the Property







### **Subject Property**









### **Old Home**





### **Henry Bauld Centre**

### **WADE** Building





### **Community Garden**









## **Surrounding Area**













### History of the Site

1915

Incorporation of the Nova Scotia Home for Colored Children (NSHCC) 1948

Henry G. Bauld Elementary School was built NSHCC Restorative Inquiry Final Report

2018

2019

Akoma Holdings' Application Initiated

2006

Regional Plan

- **1921** NSHCC opened 1978/79 NSHCC closed Two group homes were built

2014

1<sup>st</sup> Regional Plan Review Akoma Holdings Inc. established Formal apology from the Province

2015

**NSHCC** Restorative Inquiry

2020

Second Regional Plan Review Initiated African Nova Scotian Economic Action Plan

This is by no means a comprehensive account.

The history of the site is best told from the perspective of and by the community itself.



### **Planning Policies**

**Regional Plan** 

Guides where population growth and the investment of services like transit, piped water and sewer should occur

**Community Plan** 

Outlines where and how different types of development may occur. Particular uses may not be permitted in some areas, other uses may only be allowed by going to Council for approval and getting feedback from the community

Land Use Bylaw (Zoning)

Specifies what can be approved without going to Council and engaging with the public

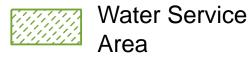
### **Planning Policies**

- Most of the property is zoned Urban Reserve (UR) which intends to protect the lands for future serviced development, beyond 2031
- Lands along Highway 7 are zoned for low density residential, community facility and highway commercial land uses
- Most of the property is outside the Water Service Area



#### Regional Plan Generalized Future Land Use







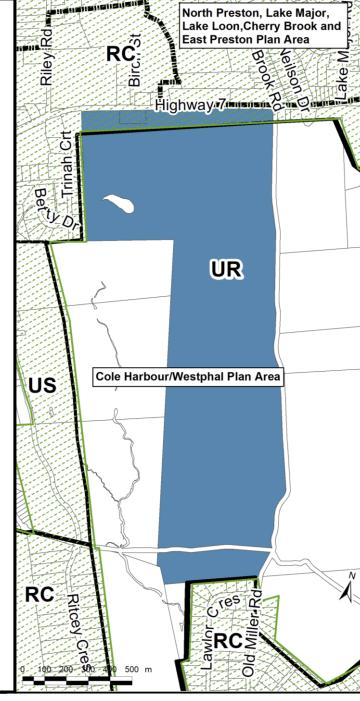
#### **Designation**

**UR** Urban Reserve

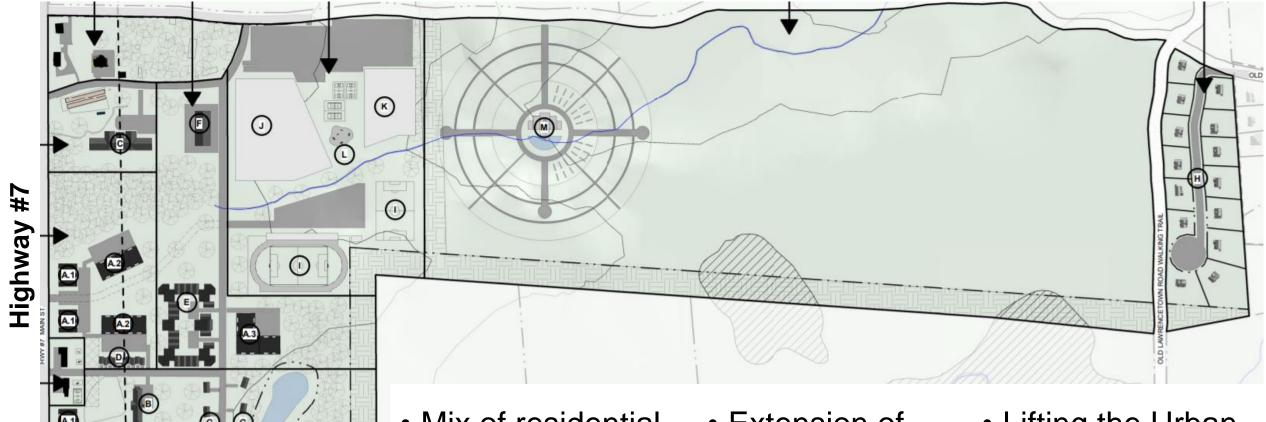
**US** Urban

Settlement

RC Rural Commuter



### Akoma Holdings' Proposal

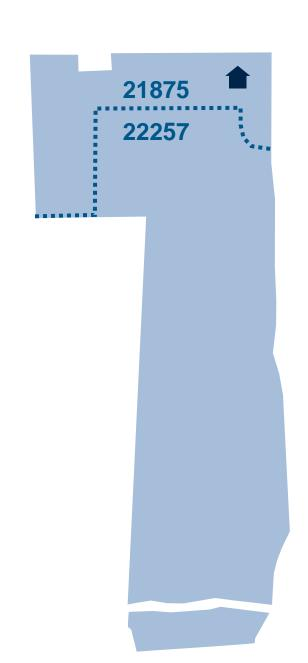


- Mix of residential, commercial, and recreational uses
- Extension of water service boundary
- Lifting the Urban Reserve policies



### Two Planning Projects Running Parallel

- Case 21875
  - Application from Akoma Holdings
  - Phases 1-4 of Akoma Holdings' Proposal
- Case 22257
  - Second review of the HRM Regional Plan
  - Phases 5-7 and Open Space Area of Akoma Holdings' Proposal





## **Case 21875: Phases 1-4**

#### Phase 1

Reuse of the old Home

#### Phase 2

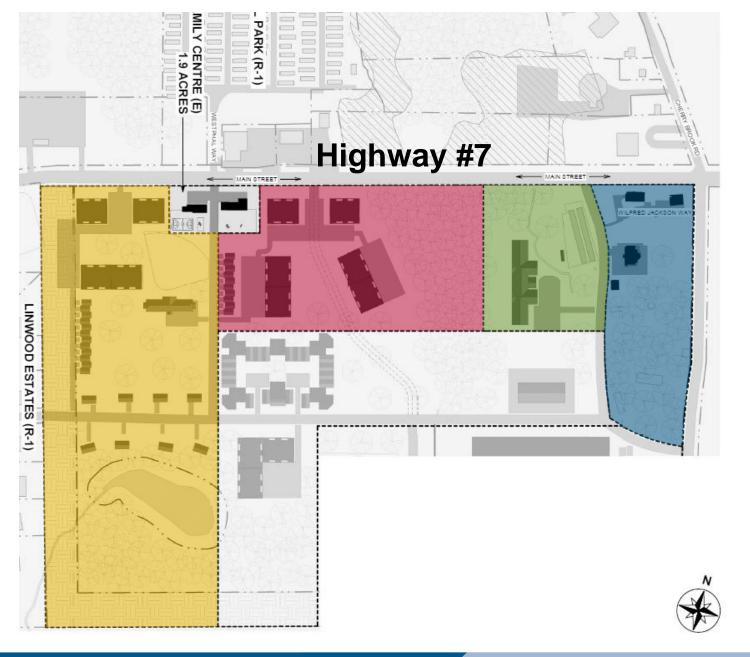
Multiple unit seniors development

#### Phase 3

A mix of housing types, mixed residential/ commercial buildings, new Akoma Children's Centre

#### Phase 4

A mix of housing types, mixed residential/ commercial buildings



- Historic sites and monuments
- Interpretive displays and signage
- Private parks and playgrounds
- Meeting space
- Offices
- Restaurants / cafes
- Lounge
- Beauty salon
- Art gallery
- Studio space
- Gift shop
- Bed and breakfast



Multiple unit seniors development



Highway #7 Mixed retail and apartments Apartment building New children's centre Townhouses / Rowhousing Single Unit **Dwellings** 



Mixed retail and apartments

Apartment buildings

Townhouses / Rowhousing



#### Application **Process Symbols** Start/End Steps shaded in light blue have Process **Preliminary** already been Information Sharing Staff Review (Public Participation) completed Document Application Decision Complete Application Council Refused nitiation Planning Yes No **Detailed Staff Public** Revisions to Process Engagement the Proposal Review 7 , red No Review Required • • • Community Council Staff Report with Staff Recommendation Recommendation We are here First Reading Application **Public** Yes No 精精精 精精精精 Hearing Refused **Decision by Regional Council Provincial Approval** Application by Service Nova Approved Refused ♦ HΛLIFΛX Refused **Scotia and Municipal** Affairs

Public Engagement Program



Guidance from HRM and Provincial African NS Affairs Offices

#### **Public Meetings**

Consultation with key interest community groups: Akoma, VOICES, AUBA, and ANSDPAD

Public Meeting

Engagement with Youth



Feedback Window



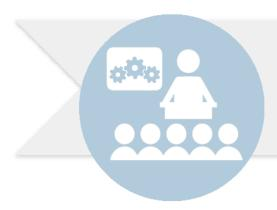
Public Hearing (before a decision is made)





### In Person Meetings

Presentation by HRM Staff on Planning Process

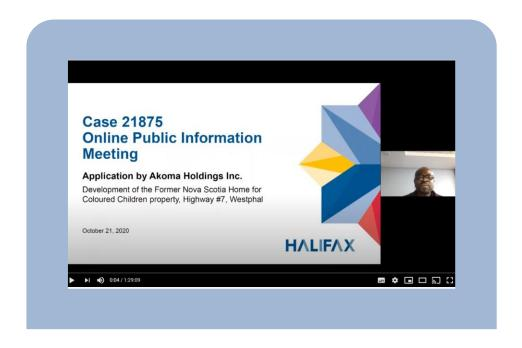








### Virtual Public Meeting – October 21, 2020



- A video recording is available on the website
- Public feedback will be collected until November 25

www.shapeyourcityhalifax.ca/akoma-formernshcc



### We want to hear from you!



Historical and Cultural Value of the Site



Size of Buildings (Height and Footprint)



Site Layout (Roads, Building Locations, Connectivity of Land Uses, Setbacks)



**Housing Types** 



Signage



Landscaping, Amenity and Recreational Space



Business and Service Uses



Parking



Servicing



**Density** 



Transportation
Network including
Transit and
Walkability







### Thank You For Your Feedback!

www.shapeyourcityhalifax.ca/akoma-formernshcc

### HALIFAX

### Ways to provide feedback after tonight's meeting until November 25

Contact the Planner

#### **Stephanie Salloum**



902-476-2792

#### Comment in the Online Forum

#### Join the Conversation

Ask a question or post a comment. Share with us how you feel about the proposed development on this site









0 comment

Recently active | Posted first